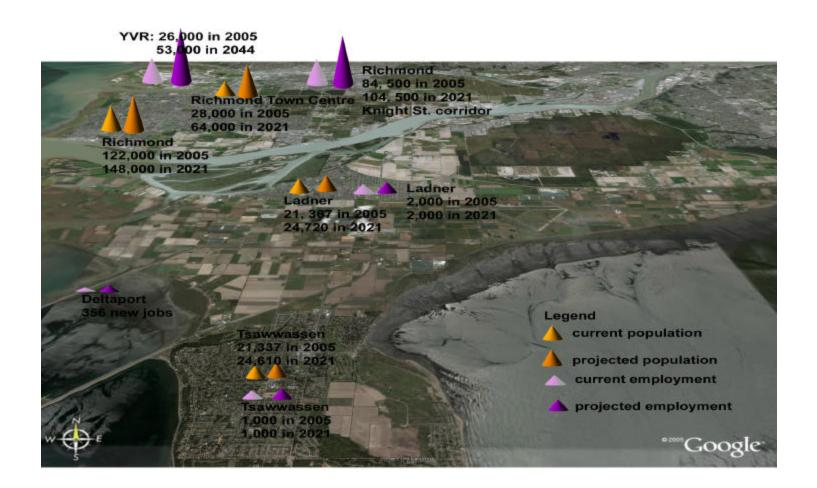
# The Lowlands Richmond, Ladner and Tsawwassen





The Lowlands

Sea Island (YVR), Richmond (Lulu Island), Ladner and Tsawwassen

## Population and Employment in the Lowlands

## Population and Employment are linked

In the Lowlands region employment growth follows population growth closely.

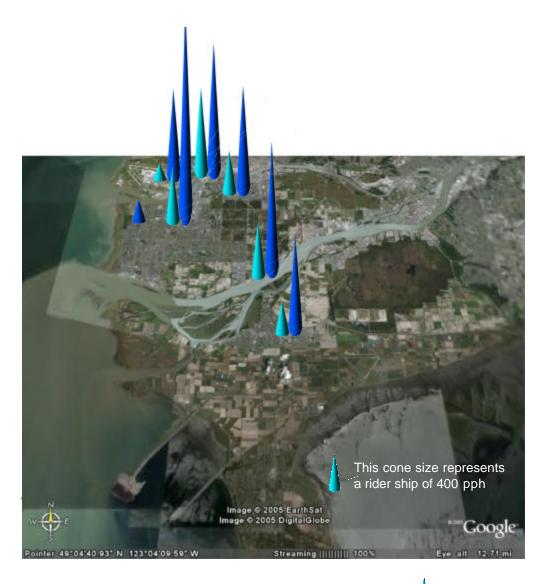
## Lowland Population Growth:

Richmond Town Centre (densification area) is experiencing the most growth, doubling by 2021.

South Delta is experiencing the least growth. Populations here are almost unchanged.

## Lowland Employment Growth

YVR's work force is doubling in size and leading the region. Richmond's Knight St. business parks are second. South Delta's job growth is almost unchanged. Deltaport is the exception.



Major transit hot spots in the area are in the Richmond Towncenter which is serviced by the 98B express bus to downtown, and is a major destination for the local buses. The planned new Skytrain line (RAV line) will connect the airport and Richmond Towncenter to Downtown Vancouver by 2010. This line is expected to increase rider ship by at least a factor of 5.

Other hot spots are shown along the mayor route from Vancouver through Richmond to the southern and eastern lying suburbs. The Arthur Laing Bridge, the Oak Street Bridge, and the Deas Tunnel are major traffic and bus route convergence points, and therefore are transit hotspots. The growth in rider ship along these points indicates the overall growth in transit demand for this area of the region.

# Transit Rider Ship Hot Spots

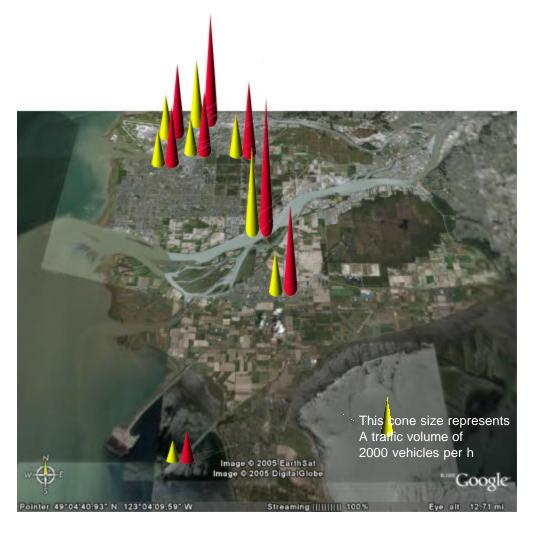
for Richmond, and South Delta Area now and projected



Rider ship now Based on 1991 and 2003 data



Rider ship projected for 2021



The current traffic hot spots are the Arthur Laing Bridge, the Oak Street Bridge, the No 2 Rd Bridge, Highway 99 and the Deas Tunnel. Congestion in Richmond occurs mainly around the town center, especially along No 2rd. Richmond's overall traffic is predicted to increase by 28% by 2021. Traffic in South Delta is only predicted to increase by 11%, but increased ferry traffic and transportation of goods are expected to hike up traffic along the Highway 99.

The transportation hot spots stay the same. In the case of the bridges and the tunnel, the traffic volumes are predicted to grow substantially. In order to speed up goods movement and decrease congestion along Hwy 99, a new highway from the Ferry Terminal towards Surrey heading East is planned for the future. Richmond's traffic volumes will greatly depend on the success of the RAV line in increasing transit use and decreasing congestion.

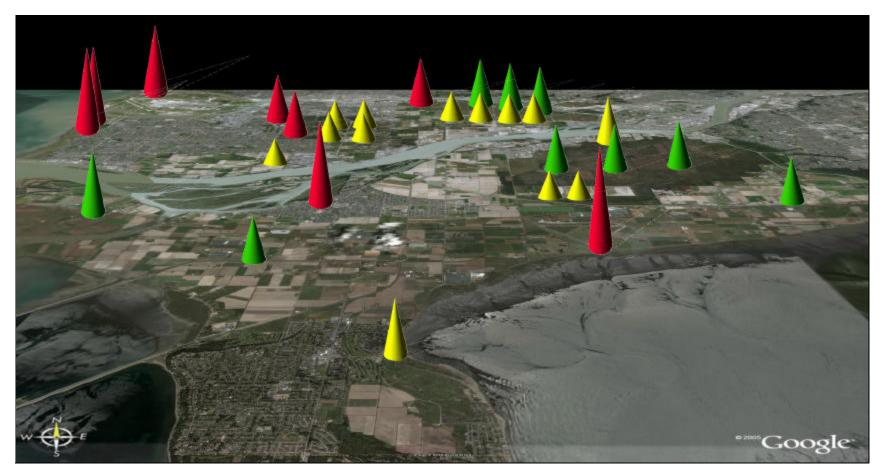
## Transportation Hot Spots

for Richmond, and South Delta Area now and projected



Transportation now
Based on 1991 and 2003 data

Trasportation projected for 2021



Critical parts of the Fraser Estuary and the ALR, the Foreshores may come under threat from development or global warming.

## FIRST ORDER HABITATS THREATENED

# "Necessary" development jeopardizes habitat

Much of the lowlands area lies below sea level. Many of the areas at the mouth of the Fraser are first order habitats with high productivity.(FREMP data) They are unfortunately also areas for transportation hubs.

Both of the airports in this region, Richmond and Boundary Bay are at the mouth of the Fraser. Both are likely to expand by 2056 and thus destroy valuable habitat areas. Vancouver airport (YVR) is on the Pacific flyway and it expansion could disrupt migratory patterns of birds not only in this region but the entire Pacific bird population.

Other threats to the ecological balance of the region lie in the expansion of urban fabric onto the ALR and foreshore. Although Delta has provisions in its OCP to protect the Foreshore, it excludes that directly adjacent to Ladner. If Ladner grows during the next 50 years with the same wording in the OCP, other areas of the Foreshore not currently being threatened may come under threat.

The Lowlands: Jamie, Greg, Marina

## Sources

## **YVR**

Airport Jobs 26,000 direct and indirect.

http://www.yvr.ca/authority/facts/eco\_impact.asp

20million by 2010.

http://www.aviation.ca/content/view/1443/117/

2044, 53,000

http://www.yvr.ca/pdf/authority/sustainability\_report\_2004.pdf

## **Richmond**

2021 population, 20%-25% seniors.

122 000 Rest now, City Centre 28,000 now and 64,000 then, rest 148 000. http://www.richmond.ca/services/planning/ocp/history/ocp202.htm

Residents are clustered with little sprawl

http://www.smartgrowth.bc.ca/downloads/Sprawl2004.pdf

80,700resident work force, 104,500jobs

knight street corridor is main business park area.

7,683 commute to work in Richmond, 1024 from Richmond.

http://www.city.vancouver.bc.ca/commsvcs/cityplans/transportation/insightintotransportation.htm

**Employment Growth Richmond** 

http://www.city.vancouver.bc.ca/ctyclerk/cclerk/000914/pe6.htm

20,000 new jobs in Richmond proper (knight street) 20,000 at YVR.

#### Delta

Industry is located at Roberts Bank, Boundary Bay airport. Policy to build over vacant industrial land.

http://www.corp.delta.bc.ca/assets/CPD/PDF/ocp\_draft\_20050901.pdf

Land Use Maps

http://www.corp.delta.bc.ca/assets/HRCP/PDF/community\_profile\_brochure.pdf

2000 jobs in Ladner and 1000 in Tsawwassen. 15000?

http://www.gvrd.bc.ca/growth/transport2021/report9-part1.pdf

## Populations in 2021

http://www.gvrd.bc.ca/growth/transport2021/report9-part1.pdf

21800 now in Ladner

http://www2.jurock.com/areainfo/ladner.asp

Ladner and tsawwassen population

http://www.corp.delta.bc.ca/assets/CPD/PDF/census2001\_population.pdf

2021 population Ladner 21367 2021 (24720) and Twwassen 21337 2021 (24610)

http://www.corp.delta.bc.ca/assets/CPD/PDF/ocp\_draft\_20050901.pdf

http://www.corp.delta.bc.ca/assets/CPD/PDF/census2001\_population.pdf

Job growth is expected to stay flat

http://www.gvrd.bc.ca/growth/transport2021/report9-part1.pdf

## Roberts Bank

http://www.eao.gov.bc.ca/epic/output/documents/p212/d19622/1108348728953\_f26c46a9c4474ae28f98bc46cce3d3f0.pdf

Transpo- Deltaport

http://www.corp.delta.bc.ca/assets/Environment/PDF/sfpr\_municipal\_presentation.pdf

http://www.portvancouver.com/media/speech.htm

Richmond traffic information:

http://www.richmond.ca/\_\_shared/assets/Traffic\_Flow\_Map\_AM9265.pdf

Transit and traffic information present:

http://translink.bc.ca/Library/Research.asp

Transit and traffic information 1991 and 2021:

http://gvrd.bc.ca/growth/transport2021.htm

Report 3, 13 and 14

Habitat Health in Richmond from:

Fraser River Estuary Management Program(FREMP) @

http://www.bieapfremp.org/fremp/managementplan/

Development and pressure on the ALR:

"The Rise of Richmond" from Vancouver Courier, October 9th, 2005.

Sea Island, the Pacific Flyway and development disturbance. Lecture, Patrick Mooney, October 3<sup>rd</sup>?, 2005.

Environmental protection measures in Delta OCP

http://www.corp.delta.bc.ca/assets/CPD/PDF/ocp\_draft\_20050901.pdf

Hydrological information from

http://www.cmnbc.ca/